



The context

Milan in transition

Nowadays, public administrations face more than ever the so-called 'wicked problems', complex and articulated challenges among which climate change stands out.

Milan is therefore learning to act in a practical and tangible way, through innovative tools and actions to develop a new framework for growth and development.

Milan is experiencing a period of profound renewal that has demonstrated the **great level** of adaptation of the city.

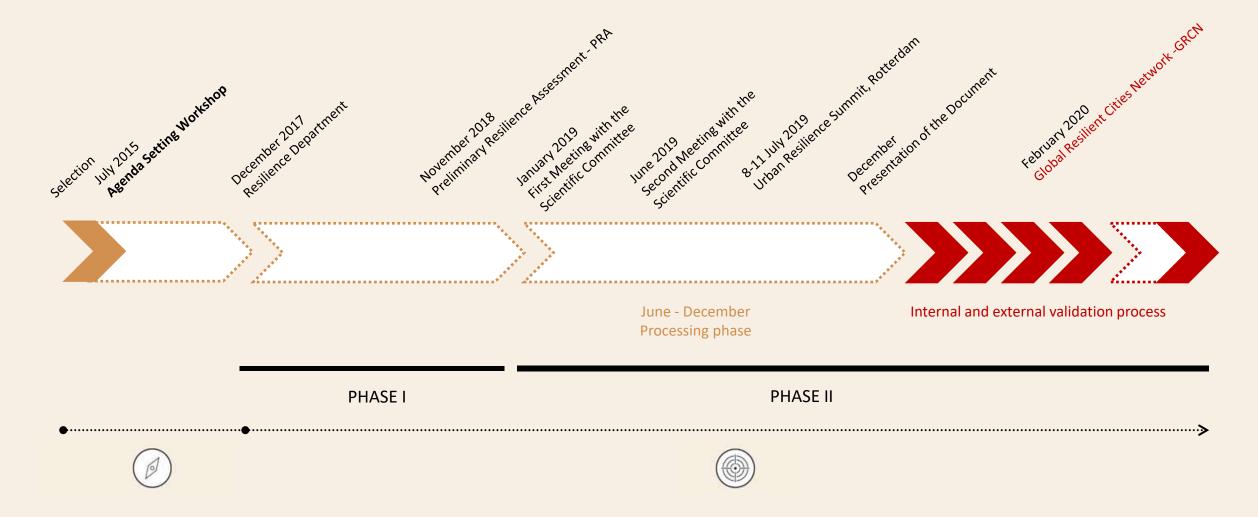








RESILIENCE STRATEGY JOURNEY









POPULATION AND HOUSING REQUIREMENTS

1.380.873 inhabitants (2017)+ 5,7% (2008-2016) + 3,6% (2050) 181,76 km² surface 7.439 1 /km² 19% foreigners 160 nationalities +229% (2030)

Potential housing demand:

Population 18-35 years (2015)



ENVIRONMENT AND CLIMATE CHANGE



79 exceedances of the Daily Limit Value for PM10 concentrations (year 2018)



+2°C annual average temperature from 1901 to 2017

* average summer ground temperature (2013-2017)



2° agricultural city of Italy

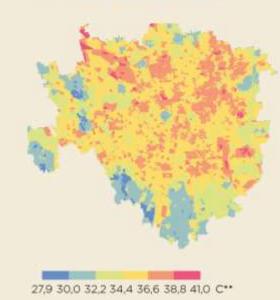


2.910 ha of agricultural surface used



2.370 farms (metropolitan area) 50 farmers markets





2017 data

Fonte: Comune di Milano, *Istat, **Bloomberg Associates, Aratos.net

Fonte: Comune di Milano





MOBILITY, SERVICES, QUALITY OF SPACE **AND LIFE**

5.300.000 trips per day (2013)

-2% border crossings (2005-2013)



Fonte: Comune di Milano

25.614.580 m²

of urban green (2017)

18,54 m2/inhab (2017) + 3.200 m2 of accessible green (2011-2017)



26 libraries

11 Universities (public and private)



23 local markets

91 weekly markets



16.000 bicycles

3.454 car sharing


(2018)

ECONOMIC AND EMPLOYMENT CONTEXT



+ 6,2% GDP in four years 2014-2017

GSP per person 10% of national GDP (2017)



% per typology

| servizi alle imprese | 39% |
|--------------------------------|------|
| commercio ingrosso e dettaglio | 25% |
| costruzioni | 9% |
| alloggio e ristorazione | 7,6% |
| manifattura | 7,3% |
| servizi alla persona | 7,1% |
| trasporto e magazzino | 3,7% |
| servizi energetici e rifiuti | 0,7% |
| | |

Fonte: Comune di Milano, "Camera di commercio di Milano



70,7% unemployment rate

6,4% of unemployment 15-64 (2016) 22% of youth unemployment (2016)



34% of multi-nationals in Italy are based in Milan



15% foireign companies in the metropolitan area (2016)



52,000 companies in Milan are managed by women (2016)*



+12,000 new start-ups (2007-2013)





The Environmental Transition Department

UNITS INVOLVED



City Resilience Department



Climate and Energy Area




Water Resources and Environmental Hygiene Area

RESPONSIBLE FOR:

- The implementation of environmental and energy policies;
- Resilience issues;
- Functions in the field of environmental protection and the fight against pollution

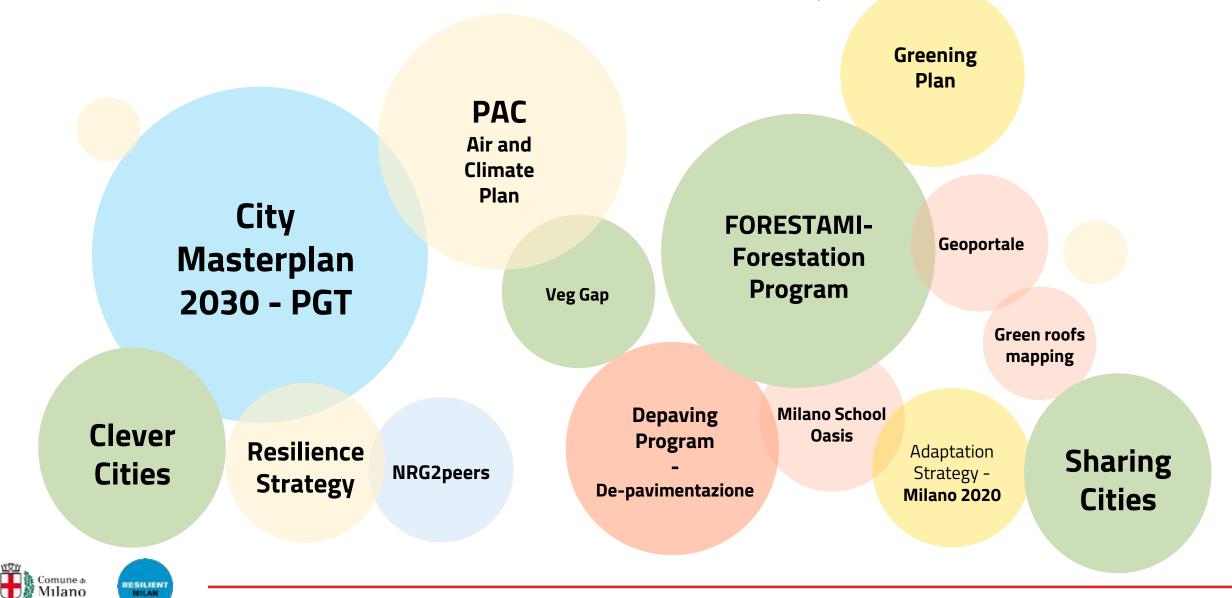








The ecosystem of Plans, actions and projects



PGT MILANO 2030

City Masterplan Milano 2030

A Green, Livable, Resilient City

Milan 2030 wants to give itself a green footprint. To this end, the PGT has downsized land use forecasts for building, thus reducing land consumption.

Water is once again the protagonist, thanks to the reopening of the Navigli (canals) and the plans for Lambro and Seveso rivers.

The green belt which will connect twenty new city parks eventually becoming the urban threshold of the Metropolitan Park.


New environmental standards favor the reduction of greenhouse gas and carbon emissions and help mitigate climate events

STRATEGIES 5 and 6



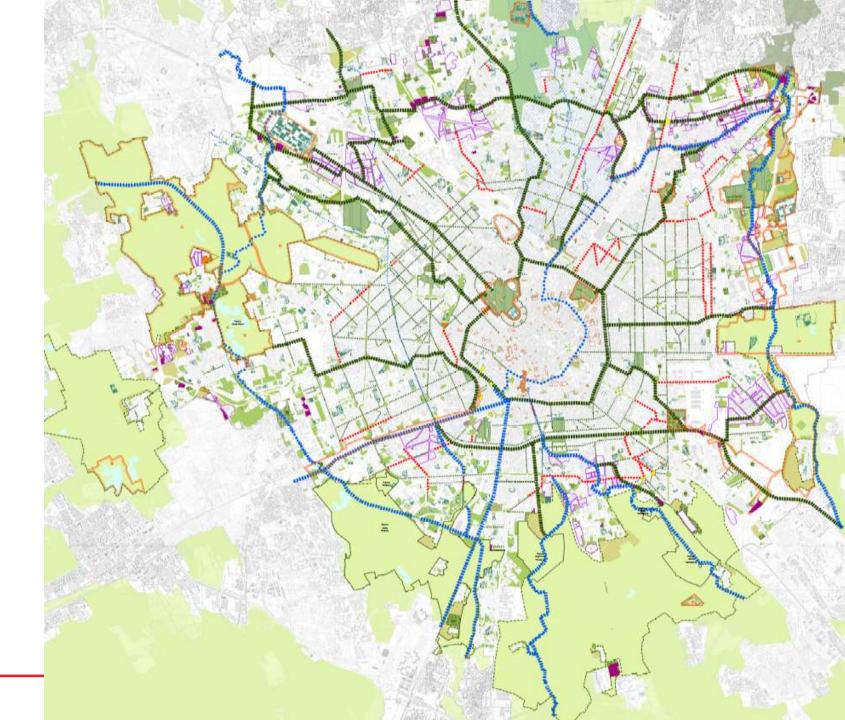
strategy 5 _ MAKE WAY FOR THE ENVIRONMENT

Green and Blue infrastructure









Art. 10 of PGT

New quality standards for all buildings

Minimizing energy consumption, re-naturalizing and maximizing the city's permeable surface, reducing the carbon footprint of both new buildings and in the regeneration of the building stock.

Shocks & stresses

- Floods flooding
- · Air and water pollution
- Heat waves and extreme heat

Stakeholders

Direzione Generale, Urbanistica, AMAT

Status

Approved







Emissions reduction and climate impact reduction index (CCPI)

Reduction of CO2 emissions

Reduction of emissions for the requalification of the existing buildings;

Carbon neutrality for new buildings

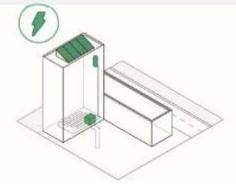
Design elements that can be used in an alternative or composite way

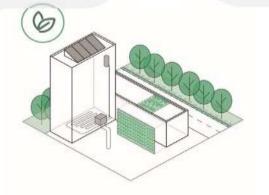
- Solutions with high energetic performance;
- Re-naturalizing interventions, also through green integrated in buildings;
- Technologies for a reduced hydric consumption and for a reuse of rainwater;
- Use of sustainable materials and/or with recycled content;
- Adoption of surface finishes with a high coefficient of solar reflectance;
- Solutions for sustainable mobility.

Achievement of a climate impact reduction index -RIC as the relationship between green areas and the territorial surface of the intervention

Design elements that can be used in an alternative or composite way

- Permeable surfaces on the ground;
- Greened permeable surfaces on the ground;
- Paved permeable surfaces on the ground;
- Green roofs architecturally integrated and equipped with a drainage layer;
- Green covers for buried artifacts equipped with a drainage layer;
- Green walls architecturally integrated in buildings.





RENATURALISATION







CARBON FOORPRINT REDUCTION





Piano Piantumazioni of Milan Municipality

Tree-planting Plan



+ 122%

in three years

2020/2021

27.721 plants

20.120 trees 7.621 shrubs





Care and adopt public green

Milan Municipality

The City of Milan starts collaboration agreements or sponsorship contracts with privates to help the Administration to improve the green management in the city.

Who?

public or private, individual citizens, associations, condominiums, institutions, universities, schools, companies, stores, professional firms ...

➤ In ten years sponsorships increased by 900%, from 50 to 504 green spaces given to privates (update at 2019)







ForestaMI Forestry Program

Planting of **3 million trees by 2030** in the metropolitan area.

+5% increase in tree canopy cover Absorption **of 5 million tons of CO2** per year

Shocks & stress

- Air and water pollution
- Heat waves and extreme heat
- Degradation of urban spaces

Memorandum of Understanding between:

Comune di Milano, Città Metropolitana di Milano, Parco Nord, Parco Agricolo Sud, con il coordinamento scientifico del Politecnico di Milano

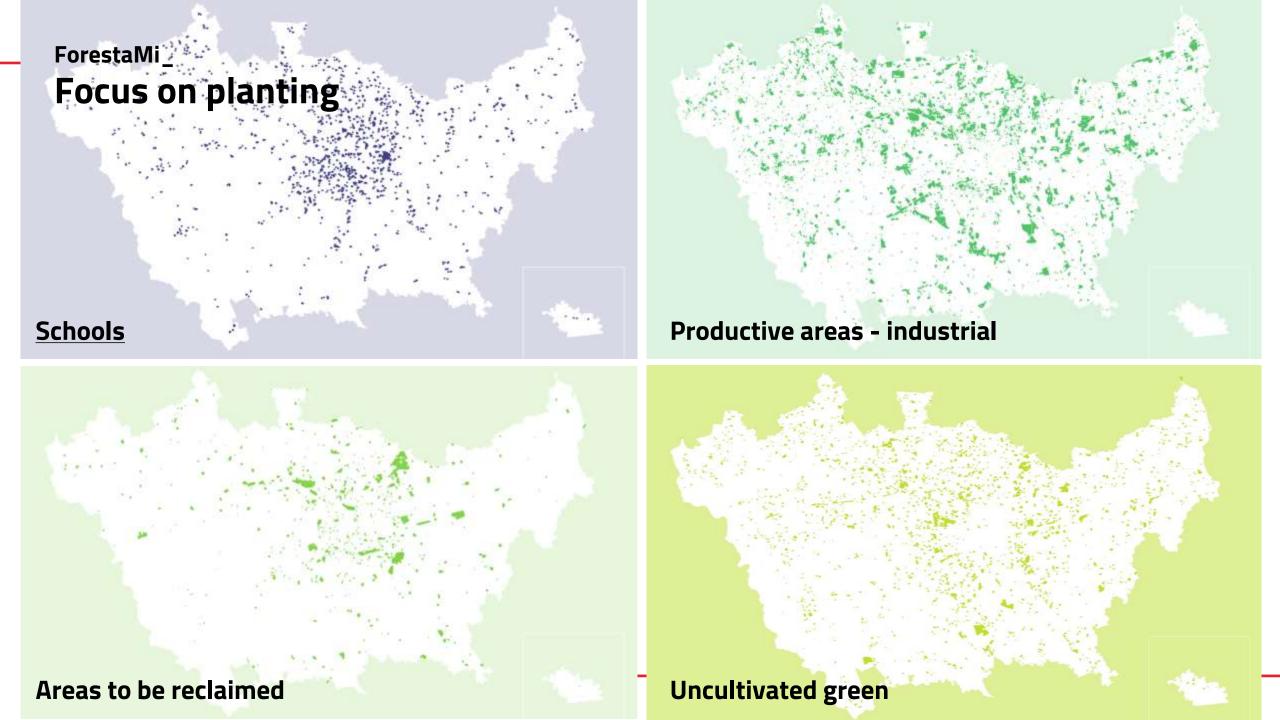
<u>Status</u> Ongoing (2018-2030)











LIFE VEG-GAP

Vegetation for Urban Green Air Quality Plans

- Evaluation of **direct and indirect effects of vegetation** on **air quality**, **temperatures** and human **health**
- Identification of the **most suitable tree species** for the city of Milan according to the meteorological, climatic and air quality components.

Shocks & stress

- Air and water pollution
- Heat waves and extreme heat
- Degradation of urban spaces

<u>Stakeholder</u>

Comune di Milano, ENEA, ARIANET, CREA, Ayuntamiento de Madrid, Città metropolitana di Bologna, MEEO S.r.l., Universidad Politécnica de Madrid

<u>Status</u>

on-going (2018-2021)









La vegetazione per un'aria più pulita e un clima migliore: un'integrazione olistica verso le città del futuro.


CLEVER Cities Milan

To keep heatwaves at bay and bring nature into the everyday lives of residents, the **CLEVER Cities Milan** team is advancing its plan to spread **green roofs and walls throughout the city**, while applying innovative business, finance and governance models to engage private actors in their design and implementation.

CLEVER Cities aim to:

- increase and improve **local knowledge of nature-based solutions**,
- demonstrate that greener cities work better for people and communities,
- contribute data and information to EU policy-making, and ultimately,
- promote and enable the uptake of nature-based solutions in urban planning world-wide.









Sharing Cities

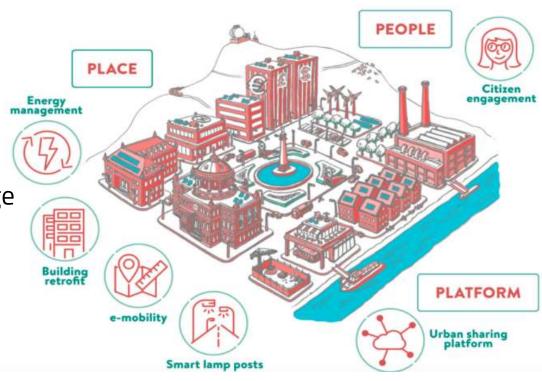
The Sharing Cities programme is a proving ground for a better, common approach to making smart cities a reality.

By fostering international collaboration between industry and cities, the project seeks to develop affordable, integrated, commercial-scale smart city solutions with a high market potential.

District smart city development focus on:

- Co-design: Citizen engagement in co-developing innovative services incentivising positive behaviour change
- Building retrofit
- Shared e-mobility
- Sustainable energy management service
- Urban sharing platform
- Smart lamp posts









Depaving Program

- **DEFINE A GOAL FOR THE DEPAVING PROGRAM** of the city of Milan
- TO EXPERIMENT INNOVATIVE PROJECTS of high environmental value, as pilot cases for the city.

Shocks & stress

- Degradation of urban spaces
- floods and inundations
- heat waves
- air and water pollution

Stakeholder

Direzione Generale, Dir. Transizione Ambientale, Dir. Urbanistica, Dir. Quartieri e Municipi, Dir. Mobilità e Trasporti, AMAT

Status Ongoing







Depaving Program

Possible depaying areas

Tav. S03 PGT ca. 174.000 mq

mapping*

ca. 278.000 mq

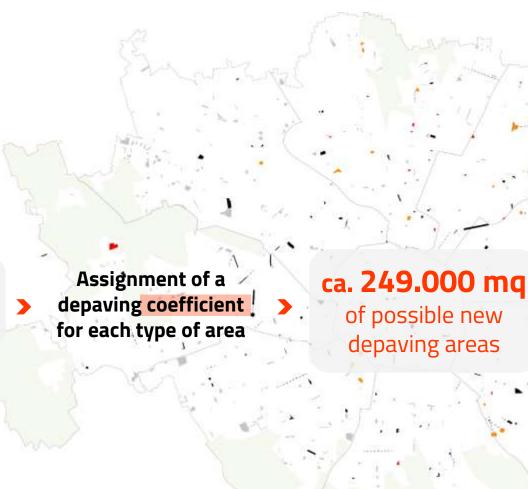
Total ca. 452.000 mq

of possible new depaying areas

Mapping resulting from the identification of possible new depaving areas, identified with the City Council Departments, citizens, municipalities or associations. Still ongoing







City mapping and Geoportale CHARLO CA GRAND

Milan Municipality is moving forward toward the use of **satellite data** and existing **database interaction**. This allows both a real time mapping of the city and it helps supporting **sustainable urban planning and design**.

The advantage of Geoportale tool is being open source and accessible both to **Administration and citizens**.

Mapping Tool

The tool collects a set of layers on a map, and is conceived as a **strategic tool** for analysis at the urban scale for internal use of the Administration, both for the **prioritization of interventions** and the identification of **opportunities/criticism**.



Layer geografici

- Suddivisione territoria
- Mobilità
- Pedonalità
- · Ciclabilità
- Piazze Aperte
- Verde
- Livelli di Falda
- Temperature Superfice
- Depavimentazione
- · Case dell'Acqua
- Edilizia Sociale
- Edifici Pubblici
- · Edifici
- · Reinventing Cities
- Sottoservizi
- PGT Piano delle rege
- PGT Piano dei Serviz
- PGT Documenti di p
- PGT Geologica
- PGT Attrezzature reli









